Maru Streets for People

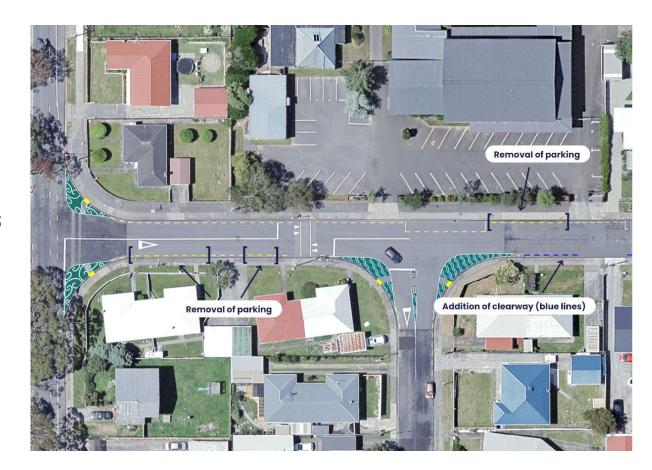
Project Update Wainuiomata Community Board meeting





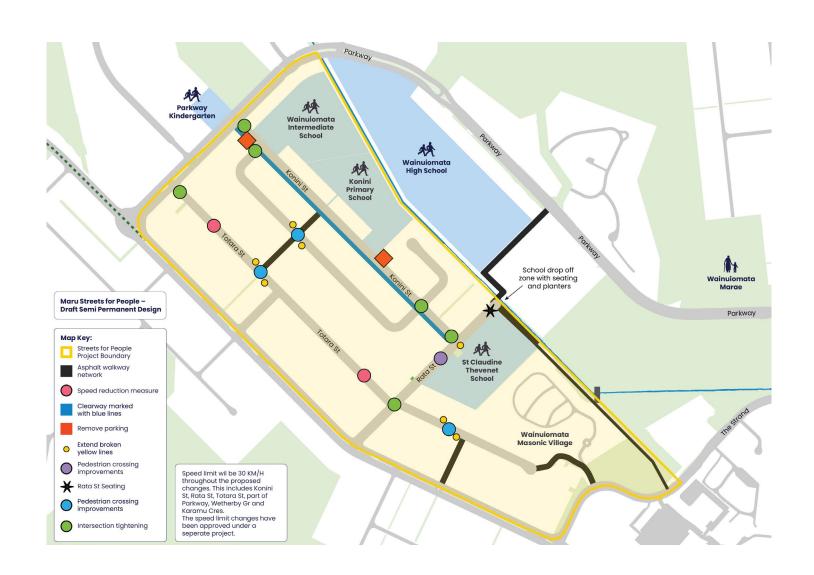
Overview

- Current problem: Heavy traffic on narrow local streets outside 3x schools, unsafe to walk/cycle to school
- Opportunity: Safety improvements and mode shift
- Speed bumps, intersection narrowing, chicanes, removing on-street parking





Site plan





Works complete







Works complete





Timeline

- January: Construction
- **February May**: Public engagement and adaption
- **June:** Present to traffic subcommittee



What the community said

- Confusion on the blue restricted parking lines on Konini St
 - "Why are they there and why cant we park to pick up our kids safely"
- Concern on the tightness of the chicanes on Totara St
 - Designs are being checked, and line marking and hit sticks are planned to be realigned for moderation.



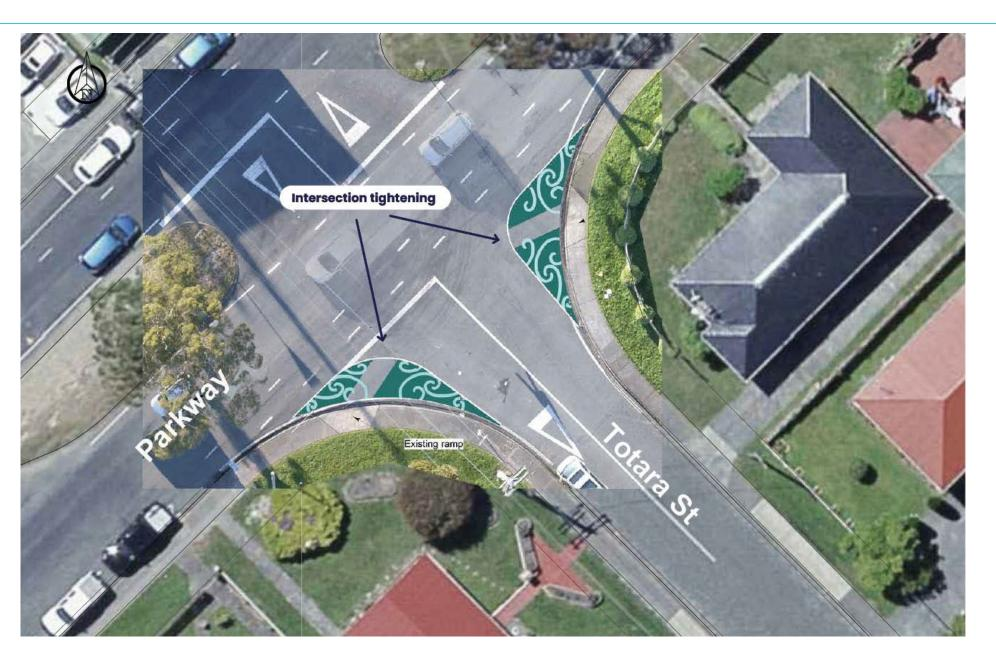
Cultural narrative of the designs

TE WHATA KAI O MĀUI - WAINUIOMATA


The abundance of food held within the store house of Māui reflects the abundance of Flora, Fauna which Wainuiomata is well known for.

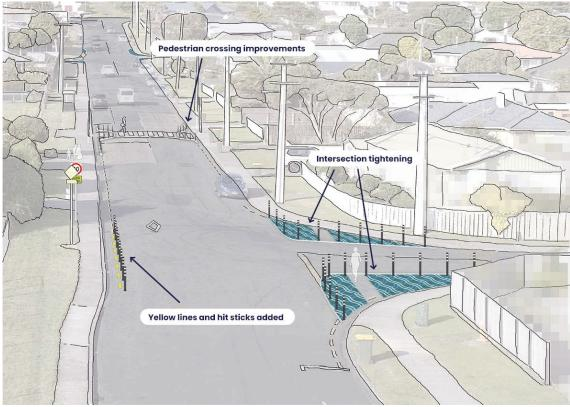
In consultation with mana whenua, the designs used in the area are based on the "Te Whata Kai o Maui" narrative













What is happening next

Parking on Konini St

- Additional signs to be installed
- Parking services team to help inform drivers of new rules.

Totara St chicanes

 Checking designs, to potentially widen hit sticks and re-align line marking

Community event 1st March at St Claudine Thevenet School







Contact

- wainuistreets@huttcity.govt.nz
- •04 570 6666
- •https://www.huttcity.govt.nz/council/our-projects/streets-for-people/semi-permanent-design